Agenda for Sept. 20

- Potential Guest Speakers
 Dr. Todd Randall (Confirmed)
- City of Thunder Bay? Aaron Koch (Chicago Resilience Office)?
- Field trip
- Topics
- Lecture 3: Sustainable Communities
 Cities, Towns, Regions

Field Trip: Nolalu Eco Centre



Northern Ontario's largest solar- and wind-powered straw bale house

Date: October 16,17,18 ?

Tours are usually 1.5 to 2 hours include drinks and snacks and Q&A and are \$4.00 pp for groups over 8. (small groups \$5 pp)

Sustainable Communities Ancient Cities to Current Policies Geography 4771

SEPT 20, 2017 GRAHAM SAUNDERS





Photo Credit: J. Jorgensen

Minoan Civilization The "100 Cities of Crete"



KNOSSOS

Settlement dates about 9000 BP. Palace dates at 3900 BP.

PHAESTOS

Late Neolithic to late Bronze Age. Settlement 5000 BP. Palace dates at about 3850 BP. Palaces built at the start of Middle Minoan period.

Art and Technology





Architecture and design

Drinking water and sewage:

Like Wells

Earthquakes

Ancient Rome



753 BC to 476 AD Romulus and Remus, on 21 April 753 BC

Extent of Roman Empire



Source: https://www.timemaps.com/civilizations/ancient-rome/

Roman infrastructure



Local roads, streets and wide longdistance highways that connected cities, major towns and military bases.

Major roads were surveyed courses, often stone-paved, cambered for drainage, flanked by footpaths and drainage ditches.

29 major military highways and 372 roads connecting 113 provinces more than 400,000 kms.

In Britain at least 4,000 kms, some are overlaid by modern roads.

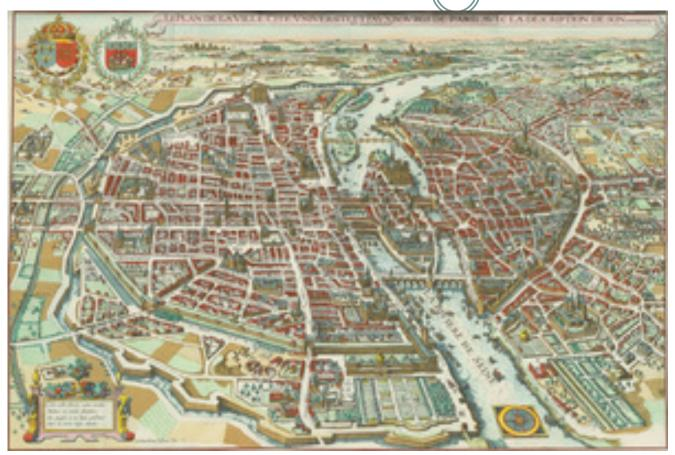
City street in Pompeii

London: circa 1500 AD



Source: http://www.nationalarchives.gov.uk

Paris: 1615 AD



Romans conquered Basin in 52 BC

Town named
"Lutetia" by Julius
Caesar.
Later Lutetia
Parisiorum

Regular grid-plan of a Roman city (300Roman feet)

Source: http://www.oldmapsofparis.com/

New Suburb Planned With Stores, Churches, Industries



NEW TORONTO SUBLIBE of Yorktown is envisaged in \$100,001,000 develop-ment planned for 1,200 some of North York consulty framiland located an Dea NED Ed. as indicated in this skitch of the protein which Discost many of its main

developments. Henner for 45,000 people, soores, charabes, adaptic, roads, advantage and green as artificial lake not included in the place of the Don Milh Development Co. hendfeld by E. P. Tarlar, Lead was purchased during past six personages.

PLAN TOWN OF 45,000 ON DON MILLS FARMS WILL COST \$200,000,000

A \$200,004,000 development which is going to enable Toeonto subsets, Yecktown, with a population of 45,000 people. will be lapsched in the Turanto Matupolitan area written the tout few execute. The project is located to what is now 2.300. zero, of farmined on Dan Rels Ed., in North York township. Bull largely on the planning stage, the development is being

made by the Dee Mile Davelapment Co., bruded by E. F. Taylor. The insequence to be made represents booses for the et, est population, sincen chowban, schools, reads, sidewalks. rerviers, industries and even an artificial laws.

Old Families to Nar

Old Families to Size?

The land which is to be discretely and the second over the last talk present to the description of the second over the last talk present to the description of the description. As the second over the



OLD OIL LAMP which she converted to electricity is displayed by Miss Essa Duncan. Furnishmes in landly for



which is being sub-divided in seen with collies haside stake with marks line of prejected house

AUCTION SALE of herd of registered Helsteins will be held March 24 by H. Maidead where furnity have neverted farm for \$2 years. While lead is subdivided. Mo. and Mrs. Maidead over voy as long as they want



RURAL MAIL CARRIER, J. Wooler who delivers on Dan Mills Rd., hopen he gets help when the 15,000 homes are built in the new conveniency of Yorkness. Some 500 homes are expected to be built to Nuitheed, nearby farms this year

CAN'T SEE USER GETTING REFUND ON FURNACE TAX merconi of the 10 per cent STUDENT, 23, LEADS

ROBBER SUSPECT

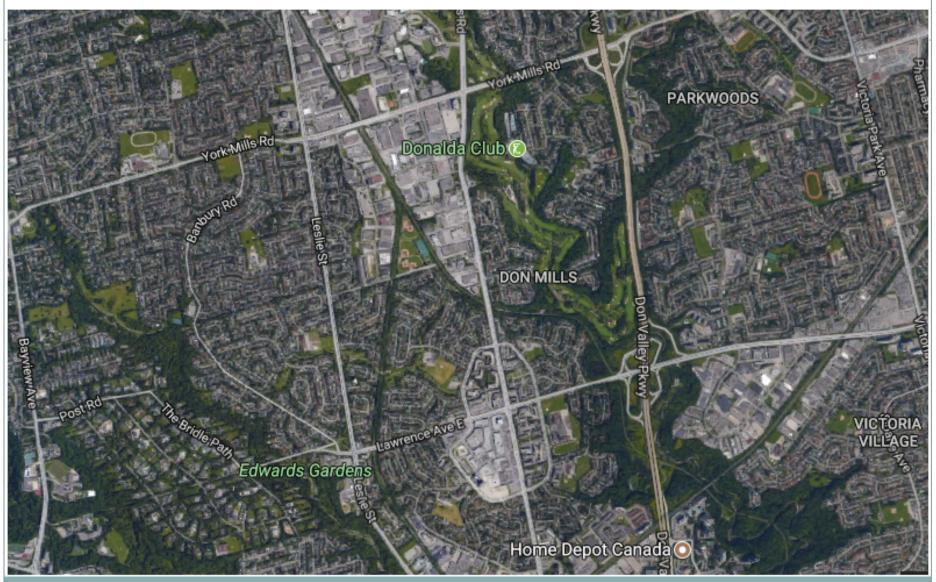
A Taxonom Riche templayer, and the considerance with the control of the control






Don Mills

Don Mills



Source: Toronto Star Archives and Google Maps



Sustainable Urban Development

The IIIs of Current Urban Development

Postwar (WW2) North America

- more dispersed urban patterns
- segregation of land uses
- longer journeys to work
- even suburbanization in European & Asian cities (core vs suburban growth, 1965-2000, M'Gonigle and Starke [2006])
- hard to service these patterns by E-efficient modes of transport
- notable quotes

- "Phoenix sprawls over the desert at a rate of 1 acre per hour ... commutes as long as 100 km from E. Penn to NYC."
- - Adler (1995)

 "By designing decentralized suburbs, with little pedestrian or bicycle access to schools, offices, shopping and recreation, we have essentially engineered physical activity out of our daily lives."

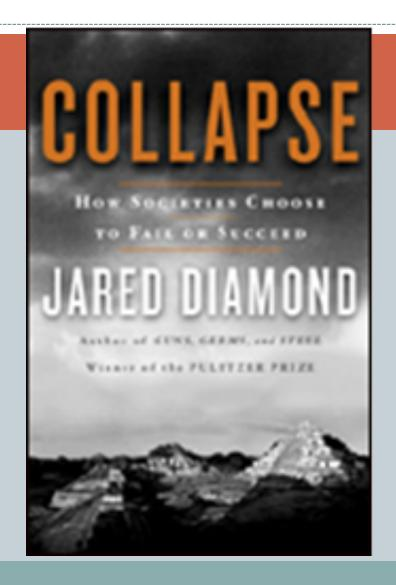
- David Suzuki

 "What we know is the likelihood of someone being obese is much lower where they can walk to shops and services near to where they live"

- K. Tomic, Geographer, U. Alberta • "Sustainability means doing things better — not doing without. Right now, Canadians consume too much, and most of it is wasted. Less than 10 percent of the energy we generate is actually used for its intended purpose."

David Suzuki

 What happens if and when the Developing World reaches our level of development and (heaven help them) our levels of consumption?



Jane Jacobs

(19)

- "Cities have the capability of providing something for everybody, only because, and only when, they are created by everybody."
- Jane's Walk is held the first weekend in May

 The Death and Life of **Great American Cities** was described by The New York Times as "perhaps the most influential single work in the history of town planning....[It] can also be seen in a much larger context. It is first of all a work of literature; the descriptions of street life as a kind of ballet and the bitingly satiric account

THE WORLD'S TOP 10 AND BOTTOM 10 MOST LIVABLE CITIES



Source: Andrew Barr / National Post,

Most liveable: 2017

1. Melbourne, Australia 2. Vienna, Austria 3. Vancouver, Canada 4. Toronto, Canada 5. Calgary, Canada 6. Adelaide, Australia 7. Perth, Australia 8. Auckland, New Zealand 9. Helsinki, Finland 10. Hamburg, Germany



Melbourne at night

Photo credit: James O'Neil

22

Least liveable: 2017

Kiev	Ukraine
Douala	Cameroon
Harare	Zimbabwe
Karachi	Pakistan
Algiers	Algeria
Port Moresby	PNG
Dhaka	Bangladesh
Tripoli	Libya
Lagos	Nigeria
Damascus	Syria



Spire in Damascus

Source: http://www.economist.com

Connections between "Livable" and Sustainable Cities?

Many measures:

Employment, home ownership, safety, etc.

Sustainable Cities Index

https://www.arcadis.com/en/global/our-perspectives/sustainable-cities-index-2016/

Combination of 32 different indicators grouped

- 1. People (Social)
- 2. Planet (Environmental)
- 3. Profit (Economic

Top 10 Sustainable Cities of the World

- Europe has the greatest number of sustainable cities in the list of 100, and are in the top 10.
- Germany is the country that contributes the highest number of sustainable cities based on this study.
- Asia is the second continent with more sustainable cities in the list
- Highest ranked North American city is <u>Vancouver</u> (Canada) #23
- Santiago de Chile (Chile) is the top South American City
- In Australia the urban area with a higher value is Canberra (Australia) #28.

Top 10 Sustainable Cities of the World, (2)

- Zurich (Switzerland)
- Singapore (Singapore)
- Stockholm (Sweden)
- Wien (Austria)
- London (United Kingdom)
- Frankfurt (Germany)
- Seoul (South Korea)
- Hamburg (Germany)
- Prague (Czech Republic)
- Munich (Germany)

For Friday, Sept. 22

Measuring sustainably

Vancouver Example

Agenda for Sept. 15

- Potential Guest Speakers
- LCRA Lakehead U? Dr. Todd Randall Grassy Narrows?
- City of Thunder Bay? Aaron Koch (Chicago Resilience Office)? The choices likely have to be limited to two!
- Field trip
- Topics
- Lecture 3a: Sustainable Communities
 Cities, Towns, Regions